

GOLD EXPLORATION UPDATE MT REMARKABLE/TREASURE CREEK

Australian Securities Exchange Announcement

27 November 2019

King River Resources- Gold Exploration Update

Highlights:

- The 2,500m Reverse Circulation ("RC") drill programme at King River Resources (KRR ASX) highgrade Mt Remarkable gold project is complete with a total of 2,677m drilled in 39 holes.
- Results received so far have returned high-grade gold intersections from the main Trudi Vein with best results of 6m @ 5.95g/t Au from 20m including 1m @ 33.7g/t Au and 3m @ 7.1g/t Au from 26m including 1m @ 17.9g/t. Assays still pending for the majority of the programme.
- Ground magnetics at Treasure Creek has helped to define a significant magnetic anomaly only 3.3km east of Emmerson's Mauritania prospect (where 20m @ 38.5g/t Au have been returned from recent drilling - Emmerson Resources ASX announcement 4/7/19).
- Gravity geophysical survey work has also been completed by Atlas Geophysics at the two priority gold targets east of Tennant Creek.

Mt Remarkable - Trudi Vein

RC drilling at King River Resources (KRR ASX) Mt Remarkable gold project is complete with a total of 39 RC holes for 2,677m. Drilling targeted the Trudi vein as well as veins identified during this year's reconnaissance exploration earlier in the year. A total of 17 holes for 1,368m were completed targeting the Trudi Main Grid area and Trudi East extensions

Results for seven holes have been returned from the Trudi drilling and show that the eastern most high-grade zone (discovered last year) continues east returning best results of 6m @ 5.95g/t Au from 20m including 1m @ 33.7g/t Au and 3m @ 7.1g/t Au from 26m including 1m @ 17.9g/t Au associated with quartz-adularia veining at the eastern most edge of the 5m grid drilling. Other results returned are summarized in Table 1 and shown in Figure 1.

Assay results are still pending for 10 more holes at Trudi:

- Four holes drilled another 20m to the east of the results highlighted above intersected similar strong structure and quartz adularia veining.
- Step-out drilling approximately 30m further east again intersected strong quartz adularia veining up plunge of a deeper previous intersection of 1m at 5.76g/t Au (KRR ASX announcement 12 October 2018, Figure 1).
- Drilling beneath the eastern most high-grade zone, where mineralisation is still open at depth. One
 hole has been drilled beneath 2018 holes which intersected broad strong structure.
- Extension exploration holes at Trudi East, where drilling is testing whether gold occurs in a near horizontal shoot below the contact with an overlying felsic rock unit. Similar controls are seen in the Pajingo gold deposits in Queensland and other epithermal gold systems where mineralization has formed along a shallow dipping trend but still reaching depths of over 500m. A significant zone of structure and quartz adularia veining (10m of broad structure with 5m of strong quartz-adularia veining) has been intersected 150m east of the Trudi grid drilling with assays pending.



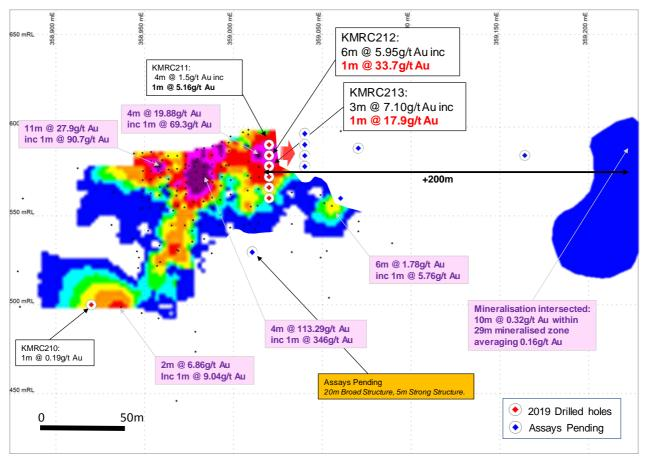


Figure 1: Long projection, looking north, showing multiple very high-grade gold zones within the Trudi Main Grid Area. Latest drilling with results shown as red dots, assays pending as blue dots.

Mt Remarkable - Reconnaissance Veins

Twenty-two RC holes for 1,309m were drilled targeting newly discovered, anomalously mineralized veins (identified during earlier 2019 reconnaissance work), including the Jeniffer, Central Dome and Camp North areas (Figure 3) with significant structure and quartz adularia veining intersected at all 3 locations (Figure 2).

Results have been returned for 3 holes at Jeniffer (Table 1) and assays are pending for the other 19 holes.



Figure 2 Quartz Adularia Veining from RC drilling at reconnaissance target in the Central Dome area (KMRC227: 26-30m)





Figure 3: Location of newly discovered mineralised veins (red ovals) outside the main project area where current RC drilling is now completed.

Table 1 Assay Results received to date

Prospect	HoleID	Northing	Easting	RL	Dip	Azimuth	From	То	Interval	Au ppm	Ag ppm	Comments
Jeniffer	KMRC0207	8106560	355630	545	-60	180	36	39	3	0.10	5.09	Jeniffer Vein
Jeniffer	KMRC0208	8106575	355630	545	-60	180	61	63	2	0.11	7.30	Jeniffer Vein
Jeniffer	KMRC0209	8106605	355630	545	-60	180	No signific	ant result				
Trudi	KMRC0210	8108639	358898	590	-61	084	97	98	1	0.19	4.20	Trudi Vein
Trudi	KMRC0211	8108696	359014	600	-50	158	0	1	1	0.28	0.90	Grahame Vein
							13	15	2	0.43	0.90	Grahame Vein
							28	32	4	1.50	2.87	Trudi Vein
						including	30	31	1	5.16	4.10	
Trudi	KMRC0212	8108697	359014	600	-56	158	2	6	4	0.18	0.40	Grahame Vein
							20	26	6	5.95	4.83	Trudi Vein
						including	21	22	1	33.70	19.10	
Trudi	KMRC0213	8108698	359014	600	-58	158	2	7	5	0.15	0.31	Grahame Vein
							26	29	3	7.08	12.83	Trudi Vein
						including	26	27	1	17.90	26.30	
Trudi	KMRC0214	8108699	359013	600	-60	158	0	3	3	0.28	0.33	Grahame Vein
							8	9	1	1.97	0.25	Grahame Vein
							31	33	2	3.46	5.45	Trudi Vein
Trudi	KMRC0215	8108700	359013	600	-62	158	0	1	1	0.30	0.25	Grahame Vein
							37	47	10	1.38	9.81	Trudi Vein
						including	39	40	1	5.40	19.10	
Trudi	KMRC0216	8108701	359012	600	-64	158	54	56	2	0.36	7.00	Trudi Vein
MGA94 Zone	2 52											



Tennant Creek: Treasure Creek Project:

Geophysical surveys and reconnaissance have commenced at two priority Treasure Creek tenements (EL31617 and EL31619). EL31617 covers the under-explored eastern extension of the Rover Gold Field that hosts numerous ironstone bodies with characteristic copper-gold +/- cobalt, silver and bismuth mineralization. EL31619 covers the under-explored eastern extension of the Tennant Creek Mineral Field and includes part of the Lone Star iron oxide copper gold (IOCG) trend which includes Emmerson Resources Mauretania deposit only 700m from the western boundary of the tenement.

Typical Tennant Creek orebodies are IOCG gold deposits characterized by magnetite and hematite iron oxide bodies mineralized with copper, bismuth, silver and gold sometimes returning bonanza style gold intersections. The ironstone bodies can typically be discovered with geophysics as they cause coincident magnetic and gravity highs (magnetite iron oxides) or just gravity highs (hematite iron oxides).

The first phase of ground magnetics has been completed at the Lonestar Trend prospect area on EL31617 with preliminary results clearly defining the main magnetic high as well as other significant trends/anomalies. The main anomaly is only 3.3km from Emmerson's Mauritania prospect where 20m @ 38.5g/t Au was returned in a diamond drill hole this year (Emmerson Resources ASX announcement 4/7/19). Figure 5 shows a preliminary magnetic image of the survey (further processing is required by geophysical consulting company Resource Potentials) and the areas yet to be surveyed this year. Gravity surveys have also been completed during November by Atlas Geophysics at the Lone Star Trend prospect area and at the Commitment Prospect (another significant magnetic high) 16km to the east of the Lone Star Trend prospect area (Figure 5). Gravity results and images are pending.

KRR is engaging in a detailed geological and geophysical review of all its Treasure Creek tenements and has already identified multiple iron oxide copper-gold targets within the granted licences (Figure 4 shows preliminary 3D images of magnetic/gravity inversion modelling for priority targets showing RC drillable depths).

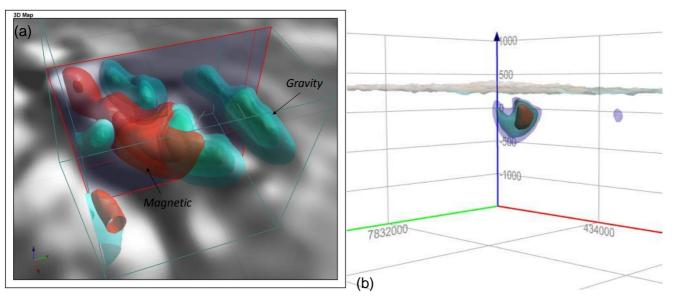


Figure 4 Preliminary Inversion Modelling of IOCG priority Targets on (a): EL31617 magnetic and gravity models and (b):EL31619 east target magnetic model.



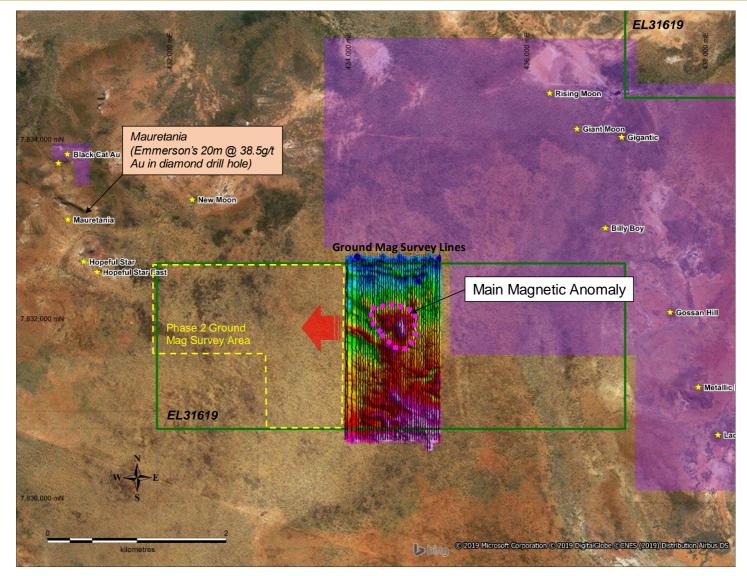


Figure 5: Preliminary ground magnetics image (to be processed) showing nearby prospects on Emmerson Resources tenements, target high magnetic anomaly and area still to be surveyed.

Drilling of the main EL31617 and EL31619 geophysical targets is planned for early next year. Environmental approvals for the planned drilling are currently being reviewed by the NT Mines department.



Table 2: RC Drill Hole Location Details for Drilling at Mt Remarkable

Holeid	Prospect	MgaN_plan	MgaE_plan	RI	Dip	Azimuth	Depth
KMRC0207	Jeniffer	8106560	355630	545	-60	180	55
KMRC0208	Jeniffer	8106575	355630	545	-59	180	78
KMRC0209	Jeniffer	8106605	355630	545	-65.5	180	144
KMRC0210	Trudi	8108639	358898	590.047	-61	21	120
KMRC0211	Trudi	8108696	359014	600.559	-50	158	36
KMRC0212	Trudi	8108697	359013	600.444	-56	158	36
KMRC0213	Trudi	8108698	359013	600.321	-58	158	36
KMRC0214	Trudi	8108699	359013	600.323	-60	158	42
KMRC0215	Trudi	8108699	359012	600.077	-62	158	60
KMRC0216	Trudi	8108700	359012	600.085	-64	158	66
KMRC0217	Camp North	8113089	356949	620	-60	330	60
KMRC0218	Camp North	8113008	356815	620	-59.2	150	48
KMRC0219	Camp North	8112689	356552	620	-59.5	150	42
KMRC0220	Camp North	8112877	356596	620	-60	180	36
KMRC0221	Camp North	8112984	356717	620	-60	150	30
KMRC0222	Central Dome	8112992	360774	620	-60.5	180	54
KMRC0223	Central Dome	8112538	361260	620	-59.3	180	72
KMRC0224	Central Dome	8112555	361260	620	-57	180	102
KMRC0225	Central Dome	8112763	362027	620	-60	360	24
KMRC0226	Central Dome	8112595	361480	620	-58	180	54
KMRC0227	Central Dome	8112960	361108	620	-58	180	36
KMRC0228	Central Dome	8112991	360932	620	-56.3	180	66
KMRC0229	Central Dome	8112994	360791	620	-56.3	180	48
KMRC0230	Trudi	359049.6	8108695.3	612.74	-50	214.6	36
KMRC0231	Trudi	359050.2	8108696.2	612.74	-55	214.6	42
KMRC0232	Trudi	359050.7	8108697	612.74	-59	214.6	48
KMRC0233	Trudi	359051.3	8108697.9	612.74	-62	214.6	78
KMRC0234	Trudi	359061	8108698	612.74	-65	182.6	84
KMRC0235	Trudi	359062	8108698	612.74	-50	160.6	120
KMRC0236	Trudi ridge	8108618	359201	673	-60	200.6	162
KMRC0237	Trudi ridge	8108853	359368	665	-57.5	193	144
KMRC0238	Trudi	8108717	359020	600.3	-63	189	96
KMRC0239	Jeniffer North	8106981	356634	620	-59.6	180	54
KMRC0240	Jeniffer North	8106979	356599	620	-61	180	42
KMRC0241	Jeniffer North	8106981	356664	620	-59.5	180	36
KMRC0242	Jeniffer North	8107000	356745	620	-60.5	180	72
KMRC0243	Jeniffer	8106585	355663	545	-60.4	180	96
KMRC0244	Jeniffer	8106590	355661	620	-60	180	60
KMRC0245	Trudi ridge	8108650	359185	677	-59	340	162



Competent Persons Statement

The information in this report that relates to Exploration Results is based on information compiled by Ken Rogers and Andrew Chapman and fairly represents this information. Mr. Rogers is the Chief Geologist and an employee of the Company, and a member of both the Australian Institute of Geoscientists (AIG) and The Institute of Materials Minerals and Mining (IMMM), and a Chartered Engineer of the IMMM. Mr. Chapman is a Consulting Geologist contracted with the Company and a member of the Australian Institute of Geoscientists (AIG). Mr. Rogers has sufficient experience of relevance to the styles of mineralisation and the types of deposits under consideration, and to the activities undertaken, to qualify as a Competent Person as defined in the 2012 Edition of the Joint Ore Reserves Committee (JORC) Australasian Code for Reporting of Exploration Results, Mineral Resources and Ore Reserves. Mr Chapman and Mr. Rogers consent to the inclusion in this report of the matters based on information in the form and context in which it appears.



254 Adelaide Tce Perth WA 6000

PO Box Z5518, Perth WA 6831

PHONE: +61 (0)8 9221 8055 FAX: +61 (0)8 9325 8088 WEB: <u>www.kingriverresources.com.au</u>



Appendix 1: King River Resources Limited, Mt Remarkable Project JORC 2012 Table 1

The following section is provided to ensure compliance with the JORC (2012) requirements for the reporting of exploration results:

SECTION 1: SAMPLING TECHNIQUES AND DATA

Criteria	JORC Code explanation	Commentary
Sampling Techniques	Nature and quality of sampling (e.g. cut channels, random chips, or specific specialised industry standard measurement tools appropriate to the minerals under investigation, such as down hole gamma sondes,	This ASX Release dated 27 November 2019 provides an update on the RC drill programme at the Company's Mt Remarkable Project.
	or handheld XRF instruments, etc.). These examples should not be taken as limiting the broad meaning of sampling.	Historical Drilling Results in this announcement for the Hunter prospect has come from Northern Star ASX Sept Quarterly Report 2006. Results for Tunganary, Middle Branch Bore, Little Gold River, Torrens and Lansdowne are from precursory review of historical reports available through WAMEX from the DMP.
		Drill and assay data for historical drilling at Mt Remarkable was sourced from annual mineral exploration reports downloaded through WAMEX and historical quarterly activity reports submitted to ASX by Northern Star Resources Ltd. Historical licences were E80/2427 and E80/4001
		Surface rock chip sampling. Samples are around 1-2kg and selected from newly discovered outcrops or float.
		Onsite XRF analysis is conducted on rock chip samples using a hand-held Niton XRF Model XL3T 950 Analyser. These results are only used for onsite interpretation and preliminary assessment subject to final geochemical analysis by laboratory assays.
		RC Sampling: No new RC drilling announced in this report
		All samples from the RC drilling are taken as 1m samples. Samples are sent to ALS Laboratories in Perth for assaying.
		Appropriate QAQC samples (standards, blanks and duplicates) are inserted into the sequences as per industry best practice. Samples are collected using cone or riffle splitter. Geological logging of RC chips is completed at site with representative chips being stored in drill chip trays.
		No new results are given in this announcement.
Sampling	Include reference to measures taken to ensure sample representivity	Historic RC Sampling:
Techniques	and the appropriate calibration of any measurement tools or systems used.	Drill and assay data for historical drilling was sourced from annual mineral exploration reports



Criteria	JORC Code explanation	Commentary
(continued)		downloaded through WAMEX and historical quarterly activity reports submitted to ASX by Northern Star Resources Ltd. For Mt Remarkable: historical licences were E80/2427 and E80/4001
		Rock Chip Sampling: Rock chip samples are recorded on a sampling sheet which includes nature of sampled site, rock type, structure site, structure orientation, size, mineralisation style. Samples are selected to give an understanding of mineralisation and alteration styles and are representative only based on sample site description.
		KRR RC drilling:
		The RC rig has a cone splitter built into the cyclone on the rig. Samples are taken on a one meter basis and collected directly from the splitter into uniquely numbered calico bags. The calico bag contains a representative sample from the drill return for that metre. This results in a representative sample being taken from drill return, for that metre of drilling. The remaining majority of the sample return for that metre is collected and stored in a green plastic bag marked with that specific metre interval. The cyclone is blown through with compressed air after each plastic and calico sample bag is removed. If wet sample or clays are encountered then the cyclone is opened and cleaned manually and with the aid of a compressed air gun.
		Geological logging of RC chips is completed at site with representative chips being stored in drill chip trays. Downhole surveys of dip and azimuth are conducted using a single shot camera every 50m to 100m to detect deviations of the hole from the planned dip and azimuth. The drill-hole collar locations were recorded using a hand held GPS, which has an accuracy of +/- 10m. At a later date the drillhole collar may be surveyed with a DGPS to a greater degree of accuracy.
	Aspects of the determination of mineralisation that are Material to the Public Report. In cases where 'industry standard' work has been done this would be relatively simple (e.g. 'reverse circulation drilling was used to obtain 1 m samples from which 3 kg was pulverised to produce a 30 g charge for fire assay'). In other cases more explanation may be required, such as where there is coarse gold that has inherent sampling problems. Unusual commodities or mineralisation types (e.g. submarine nodules) may warrant disclosure of detailed information.	Rock Chip Sampling: samples are selected specifically to give an understanding of mineralisation/alteration styles and minerals present. KRR Samples are assayed by ALS Laboratory for multi-elements using either a four acid digest followed by multi element analysis with ICP-AES (Inductively coupled plasma atomic emission spectroscopy) or ICP-MS (Inductively coupled plasma mass spectrometry) analysis dependent on element being assayed for and grade ranges). Au, Pt and Pd processed by fire assay and analysis with ICP-AES.
		Laboratory QAQC procedures summary:
		Following drying of samples at 85°C in a fan forced gas oven, material <3kg was pulverised to 85% passing 75µm in a LM-5 with samples >3kg passing through a 50:50 riffle split prior to



Criteria	JORC Code explanation	Commentary
		pulverisation. Fire assay was undertaken on a 30g charge using lead flux Ag collector fire assay with aqua regia digestion and ICP-AES finish. Multiple element methodology was completed on a 0.25g using a combination of four acids including hydrofluoric acid for near total digestion. Determination was undertaken with a combination of ICP-AES and ICP-MS instrumentation.
Drilling techniques	Drill type (e.g. core, reverse circulation, open-hole hammer, rotary air blast, auger, Bangka, sonic, etc.) and details (e.g. core diameter, triple or standard tube, depth of diamond tails, face-sampling bit or other type, whether core is oriented and if so, by what method, etc.).	Historic Drilling: Drill type was Reverse Circulation (RC) and Diamond Core (DC). RC holes were drilled with a standard face sampling 5.5" RC hammer. RC holes (WRC-001 – WRC-026) was drilled by Grovebrook Drilling using a GMC 150 rig mounted on a Mercedes Benz 4x4 model 1750l Unimog with a Ingersoll-Rand model HR 825cfm @ 400psi two stage rotary screw compressor and KL150 twin speed head with 3.5 inch rods. RC holes (08WRC059-08WRC088) was drilled by Ranger Drilling Services Pty Ltd, using a HYDCO 350 with a Cummins KTTA19 750 horsepower @ 2100 rpm rig engine. A Sullair Oil Flooded Rotary Screw - Two Stage Compressor was used (1150 cfm @ 500 psi at 2100 rpm with Air Research 1800cfm @ 800psi Booster mounted on board rig).
		DC holes (NQ) were drilled by Orbit Drilling using a Toyota Landcruiser mounted rig. KRR Drilling: The RC drilling uses a 140 mm diameter face hammer tool. High capacity air compressors on the drill rig are used to ensure a continuously sealed and high pressure system during drilling to maximise the recovery of the drill cuttings, and to ensure chips remain dry to the maximum extent possible.
Drill sample recovery	Method of recording and assessing core and chip sample recoveries and results assessed, Measures taken to maximise sample recovery and ensure representative nature of the samples. Whether a relationship exists between sample recovery and grade and whether sample bias may have occurred due to preferential loss/gain of fine/coarse material.	Historic Drilling: Sample quality of historical data is unknown however all quoted data has been checked against previous ASX reported tables and intersects by experienced KRR geologists. ASX and departmental reports were of a high standard demonstrating Northern Stars professional standards. Current Programme
		RC samples are visually checked for recovery, moisture and contamination. Geological logging is completed at site with representative RC chips stored in chip trays. Samples are collected using cone or riffle splitter. Geological logging of RC chips is completed at site with representative chips being stored in drill chip trays.



Criteria	JORC Code explanation	Commentary
		To date, no detailed analysis to determine the relationship between sample recovery and grade has been undertaken for any drill program. This analysis will be conducted following any economic discovery.
		The nature of epithermal gold-silver-copper mineralisation within competent quartz veins and host felsic volcanics are considered to significantly reduce any possible issue of sample bias due to material loss or gain.
Logging	Whether core and chip samples have been geologically and	Historic Drilling:
	geotechnically logged to a level of detail to support appropriate Mineral Resource estimation, mining studies and metallurgical studies.	Holes were geologically logged. KRR will make enquiries as to whether any historic chip trays were kept/stored.
	 Whether logging is qualitative or quantitative in nature. Core (or costean, channel, etc.) photography. The total length and percentage of the relevant intersections logged. 	KRR RC Drilling:
	The total length and percentage of the relevant intersections logged.	Geological logging is carried out on all drill holes with lithology, alteration, mineralisation, structure and veining recorded.
		Logging of RC samples records lithology, mineralogy, mineralisation, structures (foliation), weathering, colour and other noticeable features. Selected chip trays recording mineralised intervals were photographed in both dry and wet form.
		All drill holes are geologically logged in full and detailed lithogeochemical information is collected by the field XRF unit to help determine potential mineralised intersections. The data relating to the elements analysed is used to determine further information regarding the detailed rock composition and mineralised intervals.
		·
Sub-sampling techniques and sample preparation	 If core, whether cut or sawn and whether quarter, half or all core taken. If non-core, whether riffled, tube sampled, rotary split, etc. and whether sampled wet or dry. For all sample types, the nature, quality and appropriateness of the sample preparation technique. Quality control procedures adopted for all sub-sampling stages to maximise representivity of samples. Measures taken to ensure that the sampling is representative of the in situ material collected, including for instance results for field duplicate/second-half sampling. 	Historic Drilling: KRR will make enquiries as to whether any historic chip trays/diamond trays were kept/stored. The sample type and method was of a high standard, and all data was checked against previously reported ASX announcements. The sample sizes are considered to be appropriate to correctly represent the gold-silver-copper mineralisation at the Mt Remarkable Project based on the style of mineralisation (epithermal quartz vein), the thickness and consistency of the intersections and the sampling methodology.



Criteria	JORC Code explanation	Commentary
	Whether sample sizes are appropriate to the grain size of the material being sampled.	No diamond core drilling undertaken.
	material selling campion	RC samples are collected in dry form. Samples are collected using cone or riffle splitter when available. Geological logging of RC chips is completed at site with representative chips being stored in drill chip trays.
		Assay preparation procedures ensure the entire sample is pulverised to 75 microns before the sub-sample is taken. This removes the potential for the significant sub-sampling bias that can be introduced at this stage.
		RC and Rock Chip Sampling: Field QC procedures maximise representivity of samples and eliminate sampling errors, including the use of duplicate samples. Also the use of certified reference material including assay standards and with blanks aid in maximising representivity of samples.
		For fire assay a run of 78 client samples includes a minimum of one method blank, two certified reference materials (CRMs) and three duplicates. For the multi-element method, a QC lot consists of up to 35 client samples with a minimum of one method blank, two CRMs and two duplicates. The analytical facility is certified to a minimum of ISO 9001:2008.
		Field duplicates were taken every 20 th sample for RC samples.
		The sample sizes are considered to be appropriate to correctly represent the gold-silver mineralisation at the Project based on the style of mineralisation (epithermal quartz vein), the thickness and consistency of the intersections and the sampling methodology.
		The sample sizes are considered to be appropriate to correctly represent the gold-silver mineralisation at the Project based on the style of mineralisation (epithermal quartz vein), the thickness and consistency of the intersections and the sampling methodology.
Quality of assay data and laboratory tests	The nature, quality and appropriateness of the assaying and laboratory procedures used and whether the technique is considered partial or total.	Historic Drilling: o Historical holes (WRC-001 – WRC-032) 1 metre samples analysed using 50g lead collection with ICP Optical (Atomic) Emission. o Historical holes (WRD-001 – WRD-002) Samples analysed using 50g lead collection fire assay and analysed by flame Atomic Absorption Spectrometry and 25 gram Aqua-Regia digest and finished with Enhanced Inductively Coupled Plasma Optical (Atomic) Emission.



Criteria	JORC Code explanation	Commentary
		o Historical holes (WRC-033 – WRC-058) 1 metre samples analysed using 40g Aqua Regia digest with ICP Mass Spectrometry o Historical holes (08WRC059-08WRC088) At Ultra Trace, samples were sorted, dried to 45 degrees only (so Hg was not vaporised) and split where necessary then pulverised in a vibrating disc pulveriser. Au, Pt, Pd were analysed by firing a 40gm (approximate) portion of the sample. The samples were also digested and refluxed with a mixture of acids including Hydrofluoric, Nitric, Hydrochloric and Perchloric acids. To test for Hg, the samples were also digested with Aqua Regia. This partial digest is extremely efficient for extraction of gold. Sr, Rb, As, Ag, Pb, Ba, W, U, Mo, Th, Bi, Sb, Tl, Te and Hg were determined by ICPMS and Au, Pt, Pd, Cu, Fe, Mn, S, Zn, K by ICPOES.
		Rock chip and RC drill samples as received from the field are being assayed by ALS Laboratory for multi-elements using either a four acid digest (nitric, hydrochloric, hydrofluoric and perchloric acids) followed by multi element analysis with ICP-AES (Inductively coupled plasma atomic emission spectroscopy) or ICP-MS (Inductively coupled plasma mass spectrometry) analysis dependent on element being assayed for and grade ranges). Au, Pt and Pd processed by fire assay and analysis with ICP-AES. The analytical facility is certified to a minimum of ISO 9001:2008.
	For geophysical tools, spectrometers, handheld XRF instruments, etc., the parameters used in determining the analysis including instrument make and model, reading times, calibrations factors applied and their derivation, etc.	A handheld XRF instrument (Niton XRF Model XL3T 950 Analyser) is used to analyse some rock chip samples onsite. Reading time was 60 seconds. The instruments are serviced and calibrated at least once a year. Field calibration of the XRF instrument using standards is undertaken each day.
	Nature of quality control procedures adopted (e.g. standards, blanks, duplicates, external laboratory checks) and whether acceptable levels of accuracy (i.e. lack of bias) and precision have been established.	Laboratory QA/QC involves the use of internal lab standards using certified reference material, blanks, splits and replicates as part of in house procedures. The Company also submits an independent set of field duplicates for RC drilling (see above).
Verification of sampling and assaying	The verification of significant intersections by either independent or alternative company personnel.	Data entry carried out by field personnel thus minimizing transcription or other errors. Careful field documentation procedures and rigorous database validation ensure that field and assay data are merged accurately. Significant results/intersections are verified by the Company's Chief Geologist and Senior Consulting Geologist.
	The use of twinned holes.	KRR has conducted validation drilling of a selection of the historic holes including twin and scissor drilling



Criteria	JORC Code explanation	Commentary
Verification of sampling and assaying	Documentation of primary data, data entry procedures, data verification, data storage (physical and electronic) protocols.	Historic Drilling: o All quoted data has been checked against previous ASX reported tables and intersections by experienced KRR geologists.
(continued)		o Rigorous database validation ensures assay data are compiled accurately. o No adjustments have been made to the historic assay data.
		o WRD001 was drilled to twin WRC-018 with sampling produced similar grades. WRD002 was drilled near WRC-021 with grades also comparable to the RC equivalent.
		Current Programme
		Geological data was collected using handwritten sheets and imported in the field onto a laptop detailing geology (weathering, structure, alteration, mineralisation), sampling quality and intervals, sample numbers, QA/QC and survey data for RC and structural orientation data for rock chips. This data, together with the assay data received from the laboratory and subsequent survey data was entered into the Company's database.
	Discuss any adjustment to assay data.	No adjustments or calibrations will be made to any primary assay data collected for the purpose of reporting assay grades and mineralised intervals.
Location of data points	Accuracy and quality of surveys used to locate drill holes (collar and down-hole surveys), trenches, mine workings and other locations used in Mineral Resource estimation.	 Historic Drilling Holes pegged and picked up with hand held GPS 4-10m accuracy. End of hole down hole survey single shots were taken with an electronic multishot tool for most holes. Some holes were surveyed with a multishot camera. All locations reported in GDA94 Zone 52. Location of most drill holes checked by KRR during reconnaissance using hand held gps. Current Programme Rock sample and drill collar locations picked up with hand held GPS (sufficient for first pass reconnaissance). KRR RC drilling GPS pickups of exploration and step out drilling is considered adequate however infill drilling at the main Trudi vein requires more accurate pickups. KRR has used done a pick up of historic and KRR holes with a sub metre accuracy DGPS.
	Specification of the grid system used.	All rock samples, drill collar and geophysical sample locations recorded in GDA94 Zone 52.
	Quality and adequacy of topographic control.	Historic Drilling: Topographic locations interpreted from GPS pickups, DEMs and field observations (m RL).



Criteria	JORC Code explanation	Commentary
		Some holes have no RL levels listed in the historic data and KRR will calculate these depths based on DEMs and later field observations/hole pickups.
		Current Programme Topographic locations interpreted from GPS pickups (barometric altimeter), DEMs and field observations. Adequate for first pass reconnaissance. Best estimated RLs are assigned.
Data spacing	Data spacing for reporting of Exploration Results.	KRR RC drilling All holes have been picked up with a sub metre accuracy DGPS. Historic Drilling:
and distribution	Data spacing to reporting or Exploration results.	Sample spacing was based on expected target structure width, transported overburden, depth of weathering, expected depth of hole penetration and sectional horizontal coverage of each hole at 60 degrees dip.
		Current RC Programme The current close spaced drilling is on a 5m spaced vein intersection grid based on interpretation of structure. Deeper Grid Holes at 10m spacing. Exploration holes vary from 20m to 500m spacing.
	Whether the data spacing and distribution is sufficient to establish the degree of geological and grade continuity appropriate for the Mineral Resource and Ore Reserve estimation procedure(s) and classifications applied.	Historic Drilling: Sample spacing was based on expected target structure width, transported overburden, depth of weathering, expected depth of hole penetration and sectional horizontal coverage of each hole at 60 degrees dip. Drilling at the Mt Remarkable Project is at the exploration stage and mineralisation and not yet appropriate for the Mineral Resource and Ore Reserve estimation procedure(s) and classifications to be applied.
		Current Programme Sampling is for the reconnaissance exploration stage and mineralisation may not be present. KRR RC Drilling:
		Drilling at the Project is at the exploration stage and mineralisation has not yet demonstrated to be sufficient in both geological and grade continuity appropriate for the Mineral Resource and Ore Reserve estimation procedure(s) and classifications to be applied.
	Whether sample compositing has been applied.	Historic Drilling: RC drill samples were taken at one metre lengths and adjusted where necessary to reflect local variations in geology or where visible mineralised zones are encountered, in order to preserve



Criteria	JORC Code explanation	Commentary
		the samples as representative.
		Current Programme
		RC drill samples are taken at one metre lengths and adjusted where necessary to reflect local variations in geology or where visible mineralised zones are encountered, in order to preserve the samples as representative.
Orientation of	Whether the orientation of sampling achieves unbiased sampling of	Historic Drilling:
data in relation to geological structure	possible structures and the extent to which this is known, considering the deposit type.	The drill holes were drilled at an angle of -60 degrees (unless otherwise stated) on an azimuth designed to intersect the modelled mineralised zones at a near perpendicular orientation. However, the orientation of key structures may be locally variable.
		KRR drilling:
		The drill holes are drilled at an angle of -60 degrees (unless otherwise stated) on an azimuth designed to intersect the modelled mineralised zones at a near perpendicular orientation.
		However, the orientation of key structures may be locally variable and any relationship to mineralisation has yet to be identified.
	If the relationship between the drilling orientation and the orientation of key mineralised structures is considered to have introduced a sampling bias, this should be assessed and reported if material.	No orientation based sampling bias has been identified in the data to date.
Sample security	The measures taken to ensure sample security.	KRR Samples: Chain of Custody is managed by the Company until samples pass to a duly certified assay laboratory for subsampling and assaying. The rock chip and RC sample bags are stored on secure sites and delivered to the assay laboratory by the Company or a competent agent. When in transit, they are kept in locked premises. Transport logs have been set up to track the progress of samples. The chain of custody passes upon delivery of the samples to the assay laboratory.
		Library samples collected and slabbed to allow resampling and further analysis where required during and after the wet season. Pulps will be stored until final results have been fully interpreted.
		Historic Samples: o Sample security is not discussed in the historic data/reports, however all quoted data has been checked against previous ASX reported tables and intersections by experienced KRR geologists. A well-known and highly respectable lab –Ultra Trace – was used for analysis.
Audits or	The results of ay audits or reviews of sampling techniques and data.	Sampling techniques and procedures are regularly reviewed internally, as is data. To date, no



Criteria	JORC Code explanation	Commentary
Reviews		external audits have been completed on the drilling programme.

SECTION 2: REPORTING OF EXPLORATION RESULTS

Criteria	JORC Code explanation	Commentary
Mineral tenement and land tenure status	Type, reference name/number, location and ownership including agreements or material issues with third parties such as joint ventures, partnerships, overriding royalties, native title interests, historical sites, wilderness or national park and environmental settings. The security of the tenure held at the time of reporting along with any known impediments to obtaining a licence to operate in the area.	The Mt Remarkable Project consists of ten tenements, 8 granted exploration licences and 2 applications listed in table 1; 100% owned by Speewah Mining Pty Ltd (a wholly owned subsidiary of King River Resources Limited) the licences are located 200km SW of Kununurra in the NE Kimberley. The tenements are in good standing and no known impediments exist. The following native title claims partially or wholly cover the tenements: Yurriyangem Taam (WC2010/13), Malarngowem (WC1999/044), Ngarrawanji (WC1996/075) and Yarrangi Riwi Yoowarni Gooniyandi (WC2012/010). Speewah Mining also holds tenements within the Speewah Dome to the north.
Exploration done by other parties	Acknowledgment and appraisal of exploration by other parties.	Exploration by previous holders is listed in the 'other substantive exploration' section of this table. Historical licences were E80/2427 and E80/4001. o Ashton JV (1974-1983) – Kimberlite exploration including stream sediment sampling. Several kimberlites identified in the region outside current tenement.
		o Uranerz Australia Ltd (1980 to 1982) – Uranium/Base Metal Exploration including stream sampling, geological mapping, ground magnetics and radiometry. Middleton Prospect (Cu-Pb-Mo) identified (NE portion of new tenement).
		o Hunter Resources (1988-1991) – Gold exploration including BLEG stream sampling, no anomalous values.
		o Panorama Resources NL (1993-1998) – Kimberlite/Base Metal and Gold exploration including stream, rock chip and RC drilling. 6 RC holes at Middleton Prospect (within current tenement) with no significant gold. Rock Chip sampling along strike at Middleton had no anomalous gold however one sample assayed 64ppm Ag, 8.38% Cu 600m north of Middleton.
		o Northern Star Resources were the last holders of the ground (2003-2009) – see the 'other substantive exploration' section of this table.



Criteria	JORC Code explanation	Commentary
Geology	Deposit type, geological setting and style of mineralisation.	Exploration is targeting low to intermediate sulphidation epithermal gold-silver-copper mineralisation/ shallow level Cu-Au Porphyry systems within the NE Kimberly Proterozoic rocks. Potential for high grade gold targets exist in structural and litho-structural traps.
Drill hole Information	A summary of all information material to the understanding of the exploration results including a tabulation of the following information for all Material drill holes: • easting and northing of the drill hole collar • elevation or RL (Reduced Level – elevation above sea level in metres) of the drill hole collar • dip and azimuth of the hole • down hole length and interception depth • hole length. • If the exclusion of this information is justified on the basis that the information is not Material and this exclusion does not detract from the understanding of the report, the Competent Person should clearly explain why this is the case.	Drill information reported in this announcement relates to KRR's 2019 RC drilling and is presented in Tables 1-2 and Figures 1 to 3Any drill older results reported have references to the relevant ASX reports given in the text. Table 2 give collar details.
Data aggregation methods	In reporting Exploration Results, weighting averaging techniques, maximum and/or minimum grade truncations (e.g. cutting of high grades) and cut-off grades are usually Material and should be stated.	Drilling intersection quoted: o Intersection calculated using a weighted average of grade vs metres. o All single metre assays also quoted. o No metal equivalent calculations used.
	Where aggregate intercepts incorporate short lengths of high grade results and longer lengths of low grade results, the procedure used for such aggregation should be stated and some typical examples of such aggregations should be shown in detail.	The RC downhole drill intersects in this report have been reported as averages of the interval >0.1g/t Au and include up to 2m internal waste.
	The assumptions used for any reporting of metal equivalent values should be clearly stated.	No metal equivalent values are used for reporting exploration results.
Relationship between mineralisation widths and intercept lengths	These relationships are particularly important in the reporting of Exploration Results. If the geometry of the mineralisation with respect to the drill hole angle is known, its nature should be reported. If it is not known and only the down hole lengths are reported, there should be a clear statement to this effect (e.g. 'down hole length, true width not known').	o Down hole widths have been quoted in this report. Main targeted structures are sub vertical meaning true widths will be approximately 1/2 to 2/3rds of the quoted width. o Drill holes were drilled perpendicular to structure strike where possible. o Mt Remarkable is a newly acquired project and a full interpretation of the respective prospects is still yet to be done. KRR believes that additional high-grade targets will be revealed with further drilling and after a full geological review of the project is completed.
Diagrams	Appropriate maps and sections (with scales) and tabulations of intercepts should be included for any significant discovery being reported These should include, but not be limited to a plan view of drill hole collar locations and appropriate sectional views.	Maps and section are included in the body of the ASX Release: Figure 1 shows long projection of drill results. Figure 3 shows a location plan of the recently discovered mineralised veins.
Balanced reporting	Where comprehensive reporting of all Exploration Results is not practicable, representative reporting of both low and high grades and/or widths should be practiced to avoid misleading reporting of Exploration Results.	Reports on recent exploration can be found in ASX Releases that are available on our website at www.kingriverresources.com.au . The exploration results reported are representative of the mineralisation style with grades and/or widths reported in a consistent manner.



Criteria	JORC Code explanation	Commentary
Other substantive exploration data	Other exploration data, if meaningful and material, should be reported including (but not limited to): geological observations; geophysical survey results; geochemical survey results; bulk samples – size and method of treatment; metallurgical test results; bulk density, groundwater, geotechnical and rock characteristics; potential deleterious or contaminating substances.	The last holders of the ground were Northern Star Resources Ltd who initially were exploring the tenement as a private company in 2002-2003. Northern Star Resources were listed as an ASX company in 2004 and from 2004-2009 and at the main Mt Remarkable Project undertook airborne magnetics and radiometric surveys, GAIP and DDIP geophysical surveys, soil/stream sediment/rock chip sampling. Also three phases of RC drilling were completed, and two diamond core holes were drilled. Towards the end of their tenure Northern Star employed a consultant geologist to review the project. A preliminary historical data review of the new application areas show sparse early stage rock chip sampling at the Tunganary, Middle Branch Bore and Jail house prospects, and little to no work done in the other areas.
Further work	The nature and scale of planned further work (e.g. tests for lateral extensions or depth extensions or large-scale step-out drilling). Diagrams clearly highlighting the areas of possible extensions, including the main geological interpretations and future drilling areas, provided this information is not commercially sensitive.	Exploration at Mt Remarkable aims to extend current high-grade mineralisation, identify new high grade shoots on known mineralised veins and identify new mineralised veins/structures. KRR is planning reconnaissance and soil sampling and an RC drillingafter the west season.